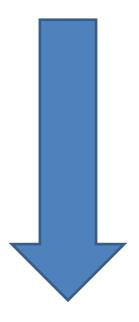
## Hon.Balasaheb Jadhav

## Arts, Commerce and Science College, Ale.

Tal: Junnar Dist: Pune, Pin code: 412411

4.1 provide Geotagged Photos of class rooms /seminar halls/Labs






19.177110°

LOCAL 11:50:44 GMT 06:20:44

Longitude 74.108636°

MONDAY 03.09.2020 ALTITUDE O METER



19.177094°

LOCAL 11:37:08 GMT 06:07:08 74.108623°

MONDAY 03.09.2020 ALTITUDE 650 METER



1, MH MSH 2, Alephata, Maharashtra 412411, India Latitude Longitude

19.177093°

74.108617°

LOCAL 11:36:52 GMT 06:06:52 MONDAY 03.09.2020 ALTITUDE 651 METER



Latitude

19.177084°

LOCAL 11:36:37 GMT 06:06:37 74.108599°

Longitude

MONDAY 03.09.2020 ALTITUDE 651 METER



19.177074°

LOCAL 11:30:07 GMT 06:00:07

Longitude 74.108658°

MONDAY 03.09.2020 ALTITUDE 591 METER





19.177048°

LOCAL 11:36:01 GMT 06:06:01

Longitude

74.108567°

MONDAY 03.09.2020 ALTITUDE 651 METER



19.177050°

LOCAL 11:35:55 GMT 06:05:55 Longitude

74.108573°

MONDAY 03.09.2020 ALTITUDE 644 METER



Latitude

19.177170°

LOCAL 11:35:16 GMT 06:05:16

Longitude

74.108650°

MONDAY 03.09.2020 ALTITUDE 633 METER



Latitude

Longitude

19.177167°

74.108635°

LOCAL 11:35:04 GMT 06:05:04

MONDAY 03.09.2020 ALTITUDE 633 METER



Longitude

19.177229°

74.108589°

LOCAL 11:34:49 GMT 06:04:49

MONDAY 03.09.2020 ALTITUDE 637 METER



Lalliuue

19.177394°

LOCAL 11:34:13 GMT 06:04:13 Longitude

74.108644°

MONDAY 03.09.2020 ALTITUDE 604 METER



Latitude

19.177400°

LOCAL 11:33:58 GMT 06:03:58

Longitude 74.108630°

MONDAY 03.09.2020 ALTITUDE O METER



19.177414°

Latitude

74.108592°

LOCAL 11:33:45 GMT 06:03:45

MONDAY 03.09.2020 ALTITUDE 608 METER

Longitude



19.1<u>77418</u>°

74.108590°

LOCAL 11:33:28 GMT 06:03:28

MONDAY 03.09.2020 ALTITUDE 608 METER



19.177105°

LOCAL 11:30:56 GMT 06:00:56

74.108587°

MONDAY 03.09.2020 ALTITUDE 0 METER



19.177115°

LOCAL 09:40 AM GMT 04:10 AM

74.108409°

MONDAY 16.03.2020 ALTITUDE O METER



19.182972°

74.094772°

LOCAL 11:31:20 GMT 06:01:20 MONDAY 03.09.2020 ALTITUDE 0 METER



LOCAL 11:31:33 GMT 06:01:33

74.108733°

MONDAY 03.09.2020 ALTITUDE 602 METER



Latitude

19.177260°

LOCAL 11:31:51 GMT 06:01:51

74.108681°

Longitude

MONDAY 03.09.2020



Latitude 19.177254°

LOCAL 11:32:04 GMT 06:02:04

74.108671°

MONDAY 03.09.2020 ALTITUDE 602 METER



19.177209°

LOCAL 11:32:19 GMT 06:02:19

74.108725°

MONDAY 03.09.2020 ALTITUDE 601 METER



19.177165°

LOCAL 11:32:25 GMT 06:02:25

Longitude

74.108792°

MONDAY 03.09.2020 ALTITUDE 602 METER









19.177115°

LOCAL 11:28:18 GMT 05:58:18

74.108409°

MONDAY 03.09.2020 ALTITUDE O METER



MH MSH 2, Ale, Maharashtra 412411, India
Latitude 19.176985° Longitude 74.109374°

LOCAL 09:14 AM GMT 03:44 AM MONDAY 16.03.2020 ALTITUDE 0 METER










19.177086°

LOCAL 11:24:53 GMT 05:54:53

74.108422°

MONDAY 03.09.2020 ALTITUDE 0 METER



19.176856°

LOCAL 12:19:48 GMT 06:49:48 Longitude

74.108446°

MONDAY 03.09.2020 ALTITUDE 0 METER



19.177115° LOCAL 09:12 AM GMT 03:42 AM

Longitude

74.108410°

MONDAY 16.03.2020 ALTITUDE O METER



19.176670°

LOCAL 11:23:13 GMT 05:53:13 Longitude

74.108473°

MONDAY 03.09.2020 ALTITUDE 0 METER



Latitude

19.177094°

LOCAL 11:20:59 GMT 05:50:59

Longitude

74.108346°



Latitude

19.177261°

LOCAL 11:20:52 GMT 05:50:52

Longitude 74.108308°



Latitude

19.177081°

LOCAL 11:20:42 GMT 05:50:42 Longitude

74.108363°



Unnamed Road, Ale, Maharashtra 412411, India

Latitude

19.176670°

LOCAL 11:20:35 GMT 05:50:35 Longitude

74.108473°




Latitude

19.177028°

LOCAL 11:16:22 GMT 05:46:22 Longitude

74.108393°



Latitude

19.177327°

LOCAL 11:16:17 GMT 05:46:17

Longitude

74.108331°



Unnamed Road, Ale, Maharashtra 412411, India

Latitude

19.176670°

LOCAL 11:15:55 GMT 05:45:55 Longitude

74.108473°



Unnamed Road, Ale, Maharashtra 412411, India

Latitude

19.176670°

LOCAL 11:15:49 GMT 05:45:49 Longitude

74.108473°



Latitude

19.177166°

LOCAL 11:15:11 GMT 05:45:11

74.108284°



Latitude

19.177150°

LOCAL 11:14:58 GMT 05:44:58

Longitude

74.108366°



19.177097°

LOCAL 11:14:42 GMT 05:44:42

Longitude 74.108580°



Latitude

19.176909°

LOCAL 11:14:19 GMT 05:44:19 Longitude

74.108439°





Latitude 19.178380°

LOCAL 09:18 AM GMT 03:48 AM 74.109287°



19.178159°

LOCAL 09:19 AM GMT 03:49 AM

74.108688°

MONDAY 16.03.2020 ALTITUDE 635 METER



19.178160°

LOCAL 09:19 AM GMT 03:49 AM

74.108857°

MONDAY 16.03.2020 altitude 655 meter



19.178128°

LOCAL 09:19 AM GMT 03:49 AM

74.108793°

MONDAY 16.03.2020 ALTITUDE 655 METER



Latitude

19.178128°

LOCAL 09:19 AM GMT 03:49 AM

74.108793°

MONDAY 16.03.2020 ALTITUDE 655 METER



Latitude

19.178122°

LOCAL 09:19 AM GMT 03:49 AM

74.108801°

MONDAY 16.03.2020 ALTITUDE 655 METER




19.178126°

LOCAL 09:19 AM GMT 03:49 AM

Longitude

74.108854°

MONDAY 16.03.2020 ALTITUDE 654 METER



Latitude

19.178172°

LOCAL 09:20 AM GMT 03:50 AM 74.108897°

MONDAY 16.03.2020 ALTITUDE 686 METER



19.178129°

LOCAL 09:20 AM GMT 03:50 AM

74.108913°

MONDAY 16.03.2020